EXHIBIT L: Health Atlas 2021 - Selected Draft Maps

CPC-2020-1365-GPA, CPC-2021-5499-GPA, ENV-2020-6762-EIR

For consideration by the City Planning Commission

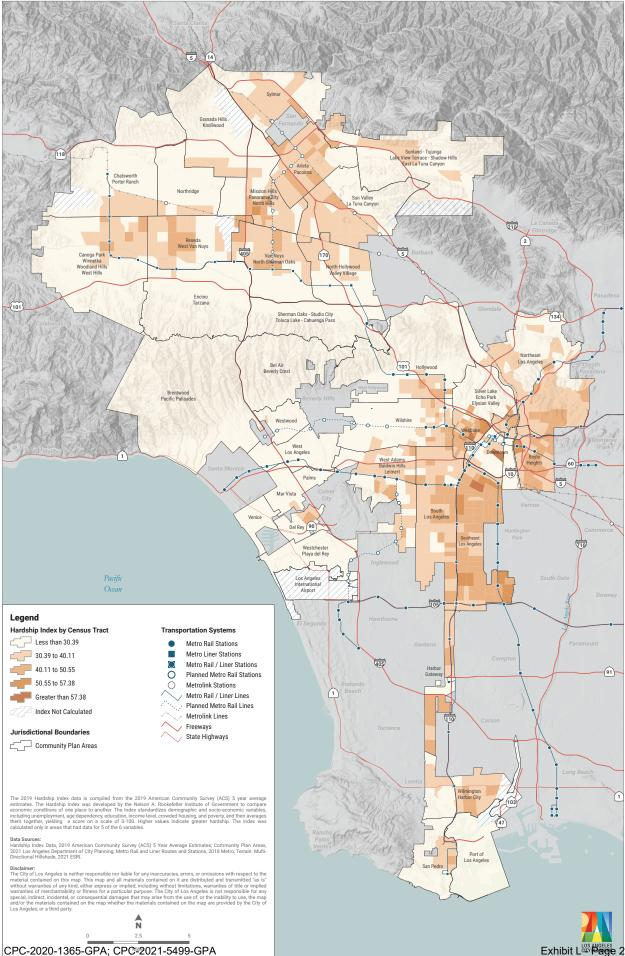
Following are four draft maps from the Health Atlas 2021, the current update to the original Health Atlas for the City of Los Angeles, 2013. These maps are provided as information and a preview of the full Health Atlas 2021. The following maps are:

- Map 19: Hardship Index
- Map 20: Median Household Income
- Map 37: Life Expectancy at Birth
- Map 113: Pollution Burden Index

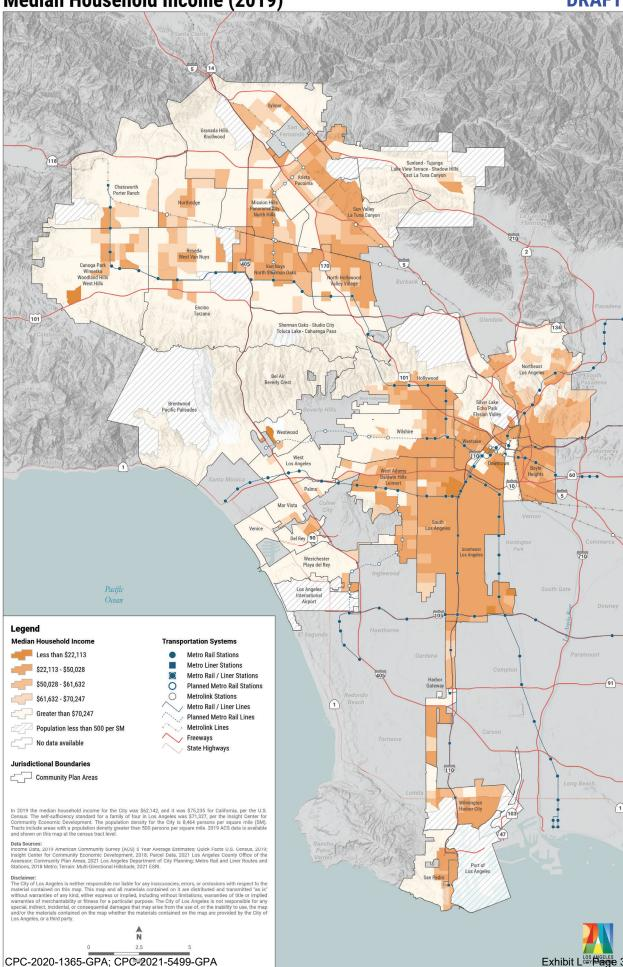
October 14, 2021







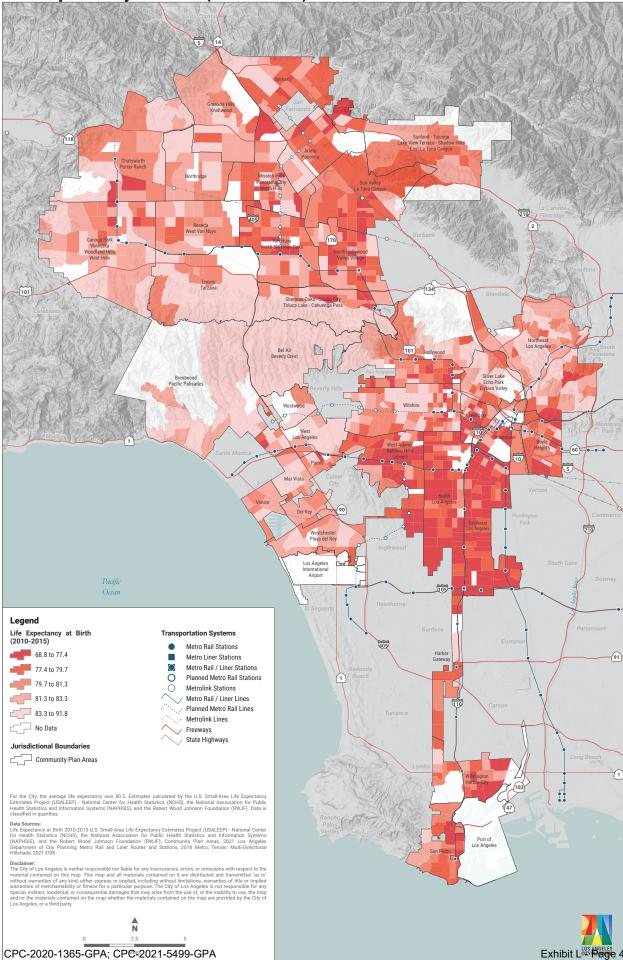
Map 20 Median Household Income (2019)



DRAFT

Exhibit Lour Bage 3

Map 37 Life Expectancy at Birth (2010-2015)



DRAFT

Map 113 Pollution Burden Index (2018)

